Discovery Report

Lower Rock Watershed, HUC 07090005

Illinois Counties – Boone, Carroll, DeKalb, Henry, Lee, Ogle, Mercer, Rock Island, Stephenson, Whiteside, Winnebago

03/24/2014



Project Area Community List

Illinois County	Illinois Community			
Boone	Caledonia, Village of			
	Chadwick, Village of			
Carroll	Lanark, City of			
Carton	Milledgeville, Village of			
DeKalb\Lee	Lee, Village of			
	Cleveland, Village of			
Henry	Colona, City of			
	Ashton, Village of			
	Dixon, City of			
Lee	Franklin Grove, Village of			
	Harmon, Village of			
	Nelson, Village of			
	Steward, Village of			
Mercer	Sherrard, Village of			
	Adeline, Village of			
	Byron, City of			
	Creston, Village of			
	Davis Junction, Village of			
	Forreston, Village of			
Ogle	Hillcrest, Village of			
	Leaf River, Village of			
	Mount Morris, Village of			
	Oregon, City of			
	Polo, City of			
	Stillman Valley, Village of			
Ogle\Lee	Rochelle, City of			
	Carbon Cliff, Village of			
	East Moline, City of			
	Hillsdale, Village of			
	Milan, Village of			
Rock Island	Moline, City of			
INUCK ISIAIIU	Oak Grove, Village of			
	Port Byron, Village of			
	Rapids City, Village of			
	Rock Island, City of			
	Silvis, City of			

Project Area Community List (continued)

Illinois County	Illinois Community		
Rock Island\Henry	Coal Valley, Village of		
Rock Island\Mercer	Reynolds, Village of		
Stephenson	German Valley, Village of		
	Coleta, Village of		
	Erie, Village of		
	Lyndon, Village of		
Whiteside	Morrison, City of		
Winteside	Prophetstown, City of		
	Rock Falls, City of		
	Sterling, City of		
	Tampico, Village of		
	Machesney Park, Village of		
	Rockford, City of		
Winnebago	Rockton, Village of		
Winnebago	Roscoe, Village of		
	South Beloit, City of		
	Winnebago, Village of		
Winnebago\Boone	Loves Park, City of		
Wisconsin County	Wisconsin Community		
Rock	Beloit, City of		

Table of Contents

I.	General Information	5
II.	Watershed Stakeholder Coordination	8
III.	Data	
i.	Data That Can be Used for Flood Risk Products	
ii.	Other Data and Information	
IV.	Risk MAP Needs and Recommendations	
i.	Floodplain Studies	
ii.	Mitigation Projects	
V.	Appendix and Tables	
VI.	Bibliography	

List of Figures

Figure 1. Lower Rock Watershed HUC 07090005	5
Figure 2. LiDAR Status for Illinois	12
Figure 3. Lower Rock Levees.	
Figure 4. Illinois Streams of Concern	

List of Tables

Table 1. NFIP Participation Status and Population	6
Table 2. Lower Rock Watershed Post-Discovery Meetings	10
Table 3. Data Collection for Lower Rock Watershed	11
Table 4. USGS Stream Gages	13
Table 5. MHMPs: Status and Availability	
Table 6. Streams of Concern Categorization	15
Table 7. CRS Communities	16
Table 8. Recent CAVs/CACs	20
Table 9. Digital Flood Insurance Rate Map Status	22
Table 10. Mapping Needs	23
Table 11. Mitigation Projects	27

List of Appendices

Appendix A: Pre-Discovery Meeting Contacts & Materials

Appendix B: Stakeholder Contact Information & Meeting Invitations

Appendix C: Discovery Meeting Handouts

Appendix D: Discovery Meeting Attendance, Summary & Comments

Appendix E: Discovery Maps

Appendix F: Discovery Meeting Participant Feedback

Appendix G: Comprehensive List of Mapping Needs

Appendix H: Post-Discovery

I. General Information

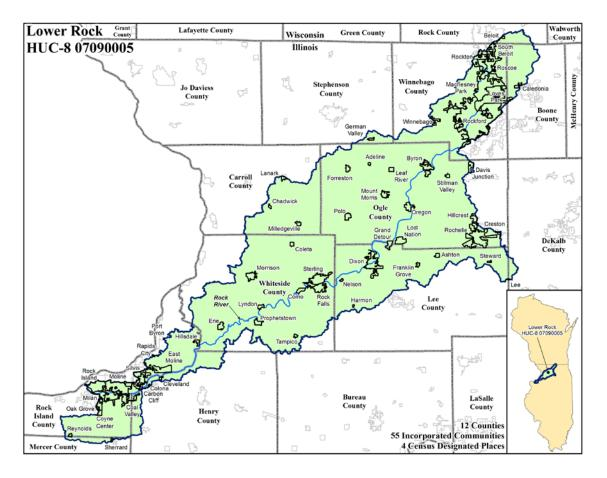


Figure 1. Lower Rock Watershed HUC 07090005

The Rock River originates in the Horicon Marsh in Rock County, Wisconsin, and flows in a southerly direction until it enters Illinois just south of Beloit, Wisconsin. The Rock River continues to flow south through Winnebago County, Illinois, where two of its largest tributaries, the Pecatonica River (drainage area of 2643 square miles) and the Kishwaukee River (drainage area of 1247 square miles), join it. The river continues to flow southwest across Illinois and enters the Mississippi River just below the City of Rock Island, Illinois. The third largest tributary, the Green River (drainage area of 1121 square miles), flows into the Rock River in Rock Island County, Illinois (IEPA, 1996). Each of the watersheds of these three tributary rivers has been assigned a Hydrologic Unit Code (HUC) 8 designation.

The main stem of the Rock River has two HUC8 watershed designated units, the Lower Rock River Watershed HUC 07090005 and the Upper Rock River Watershed HUC 07090001. The reach of the Rock River in Illinois is completely within the Lower Rock River HUC8 designated area. Within Illinois, the river has a drainage area of about 5317

square miles and is approximately 163 miles in length. Agricultural lands occupy the majority of the watershed area (ISWS, 2004).

The Lower Rock River watershed covers a total of 1,374,187 acres in Boone, Carroll, DeKalb, Henry, Lee, Mercer, Ogle, Rock Island, Stephenson, Whiteside, and Winnebago Counties in Illinois (IEPA, 1996). The three cities within the watershed with the largest populations are Rockford (152,871), Moline (43,483), and Rock Island (39,108). The communities that lie entirely and partly within the Lower Rock River watershed are listed with their U.S. Census Bureau 2010 populations in Table 1 (U.S. Census Bureau, 2010).

The National Flood Insurance Program (NFIP) is administered by the Federal Emergency Management Agency (FEMA). In 1968, Congress created the NFIP to help provide a means for property owners to financially protect themselves. The NFIP offers flood insurance to homeowners, renters, and business owners if their community participates in the NFIP. Participating communities agree to adopt and enforce ordinances that meet or exceed FEMA requirements to reduce the risk of flooding. The NFIP status of the Lower Rock River watershed communities is listed in Table 1 (FEMA, October 21, 2013).

County	Name	NFIP Status	2010 Census Population
Roopo	Boone County	Yes	54,165
Boone	Caledonia, Village of	No	197
	Carroll County	Yes	15,387
Carroll	Chadwick, Village of	No	551
Carloi	Lanark, City of	Yes	1,457
	Milledgeville, Village of	Yes	1,032
DeKalb	DeKalb County	Yes	105,160
DeKalb\Lee	Lee, Village of	No	337
	Cleveland, Village of Yes		188
Henry	Colona, City of	Yes	5,099
	Henry County	Henry County Yes	
	Ashton, Village of	Yes	972
	Dixon, City of	Yes	15,733
	Franklin Grove, Village of	No	1,021
Lee	Harmon, Village of	No	120
	Lee County	Yes	36,031
	Nelson, Village of	Yes	170
	Steward, Village of	Yes	256

Table 1. NFIP Participation Status and Population

County	Name	NFIP Status	2010 Census Population	
Mercer	Mercer County	Yes	16,434	
Mercer	Sherrard, Village of	No	640	
	Adeline, Village of	No	85	
	Byron, City of	Yes	3,753	
	Creston, Village of	No	662	
	Davis Junction, Village of Yes		2,373	
	Forreston, Village of	Yes	1,446	
Ogle	Hillcrest, Village of	Yes	1,326	
Ogle	Leaf River, Village of	Yes	443	
	Mount Morris, Village of	No	2,998	
	Ogle County	Yes	53,497	
	Oregon, City of	Yes	3,721	
	Polo, City of	Yes	2,355	
	Stillman Valley, Village of	No	1,120	
Ogle\Lee	Rochelle, City of	Yes	9,574	
	Carbon Cliff, Village of	Yes	2,134	
	East Moline, City of	Yes	21,302	
	Hillsdale, Village of	Yes	523	
	Milan, Village of	Yes	5,099	
	Moline, City of Yes		43,483	
Rock Island	Oak Grove, Village of	No	396	
	Port Byron, Village of	Yes	1,647	
	Rapids City, Village of	Yes	959	
	Rock Island, City of	Yes	39,018	
	Rock Island County	Yes	147,546	
	Silvis, City of	Yes	7,479	
Rock Island\Henry	Coal Valley, Village of	Yes	3,743	
Rock Island\Mercer	Reynolds, Village of	Yes	539	
Stephenson	German Valley, Village of	No	463	
	Stephenson County	Yes	47,711	
	Coleta, Village of	No	164	
	Erie, Village of	Yes	1,602	
Whiteside	Lyndon, Village of	Yes	648	
	Morrison, City of	Yes	4,188	
	Prophetstown, City of	Yes	2,080	
	Rock Falls, City of	Yes	9,266	

Table 1. NFIP Participation Status and Population (continued)

County	Name	NFIP Status	2010 Census Population	
	Sterling, City of	Yes	15,370	
Whiteside	Tampico, Village of	No	790	
	Whiteside County	Yes	58,498	
	Machesney Park, Village of	Yes	23,499	
	Rockford, City of	Yes	152,871	
	Rockton, Village of Suspende		7,685	
Winnebago	Roscoe, Village of Yes		10,785	
	South Beloit, City of	Yes	7,892	
	Winnebago County	Yes	295,266	
	Winnebago, Village of	No	3,101	
Winnebago\Boone	Loves Park, City of	Yes	23,996	
	Wiscons	sin		
Rock	Beloit, City of	Yes	36,966	
	Rock County	Yes	160,331	

Table 1. NFIP Participation Status and Population (continued)

(FEMA, 10/21/2013) (U.S. Census Bureau, 2010)

II. Watershed Stakeholder Coordination

This Risk MAP (Mapping, Assessment, and Planning) project complements work undertaken during the FFY2009 transition year, which includes updates to the hydrology and hydraulics of the Rock River in Rock Island, Whiteside, Henry, Lee, and Ogle Counties. The study of the Rock River was initiated on the basis of findings from the Scoping meetings in these counties during Map Modernization FY2005-2009 and the inconsistencies in flood elevations for the Rock River reported in the Special Problems Report prepared by the Illinois State Water Survey (ISWS). A pre-Discovery project narrative, the Scoping meeting reports, and the Special Problems Report are available in Appendix A.

The Discovery phase included an investigation of existing terrain, flood hazard data, and flood risk data; broad data mining for development of an initial Discovery map; and a detailed data collection to refine the Discovery maps, which were prepared by the ISWS. The ISWS did not perform scoping for countywide Digital Flood Insurance Rate Map (DFIRM) mapping for Winnebago County. Thus the Winnebago County/Lower Rock Watershed Stakeholder Coordination phase of Discovery was initiated with a conference call to the Winnebago County Floodplain Administrator during which time FEMA's Risk MAP program and the Discovery process were reviewed and discussed. A project team

meeting was held with key Winnebago County officials on December 21, 2010, in Rockford, Illinois. During the meeting, an overview of the Risk MAP program and the Discovery process was provided by the ISWS staff. Information concerning Lower Rock River watershed projects and flood risk concerns was exchanged between the ISWS staff and community officials. A summary of the project team meeting and other Pre-Discovery materials are available in Appendix A.

Prior to the Discovery meeting, a contacts database was created using available websites and directories and making phone calls to the communities. These calls included an overview of the Risk MAP program and Discovery process. An invitation list for the Winnebago County Discovery meeting was compiled from the information gathered for the contacts database. Approximately four weeks prior to the meetings, ISWS sent letters to invited stakeholders, providing a background of the Risk MAP program and an invitation to attend a Discovery meeting. The contact information and invitations are available in Appendix B.

Only a small part of the Lower Rock HUC8 lies in Wisconsin. Although coordination with Wisconsin at any level was not specifically required in the Mapping Activity Statement, ISWS did reach out to Wisconsin DNR. Five members of the Wisconsin DNR attended the Discovery Meeting on January 25, 2011. Wisconsin DNR staff led discussions with communities located near the Illinois-Wisconsin state line.

The Winnebago County Lower Rock Watershed Discovery meeting was hosted by the ISWS on behalf of FEMA. The meeting was held at the following place, date, and time.

Wednesday, January 25, 2011/1:00 PM-3:00 PM RMAP Conference Room 313 N. Main Street Rockford, Illinois

The Discovery meeting lasted approximately two hours and consisted of introductory presentations followed by a break-out session in which stakeholders could review the Discovery map, ask questions, and provide comments and revisions.

Presentations were given describing Risk MAP program goals and objectives, hazard mitigation projects, FEMA's Community Rating System (CRS), the National Flood Insurance Program (NFIP), and the Discovery meeting goals and objectives. The meeting materials are available in Appendix C.

For the break-out session, Discovery maps were available for review at five stations, and each station was staffed by meeting personnel. After reviewing the maps and clarifying any questions, stakeholders completed comment forms that included their contact information and recommended revisions or general feedback about flood risk issues and mitigation

efforts. The meeting summary, attendance, and comments are available in Appendix D. The Discovery Map is available in Appendix E.

As part of the ongoing outreach process meeting, participants received a meeting survey seeking their feedback on the Discovery meeting. The survey results are available in Appendix F. Following the meeting, a list of streams of concern for the Lower Rock watershed was compiled and is found in Appendix G.

After the review of the Discovery meeting comments, a follow-up technical meeting was held to discuss the Rock River tributaries to be included in the scope of work within Winnebago County. The *Winnebago County Hydrologic and Hydraulic Analysis, Proposed Scope of Work* is found in Appendix H. In addition, Lower Rock River Technical Meetings were held to review new study data and draft maps that were part of the Lower Rock Risk MAP project. The Post-Discovery meeting summaries are found in Appendix H. The Lower Rock Technical Meetings are listed in Table 2.

Meeting Type / Topic	Date	Location
Lee and Ogle Counties Rock River Study Technical Outreach Meeting	04/05/2011	Ogle County Courthouse 105 S. 5 th Street Oregon, IL 61061
Winnebago Discovery Technical Follow-Up Meeting	09/27/2011	Rockford City Hall 425 East State Street Rockford, IL
Rock Island, Henry, and Whiteside Counties Rock River Study Technical Outreach Meeting	12/05/2011	Rock Island County Office Building 1504 3 rd Avenue Rock Island, IL 61201
Rock Island, Henry, and Whiteside Counties Rock River Study Technical Outreach Meeting	12/06/2011	Sterling City Hall 212 3 rd Avenue Sterling, IL 61801
Winnebago County/Rock River Study Technical Outreach Meeting	05/01/2013	Regional Planning & Design Center 315 North Main Street Rockford, Illinois 61101

Table 2. Lower Rock Watershed Post-Discovery Meetings

III. Data

A list of the data collected, the deliverable or product in which the data are included, the source of the data, and any pertinent comments is provided in Table 3. These data can be used for flood risk products and additional information to benefit the project.

Data Types	Description	Source	Deliverable
Areas of Mitigation Success	Successful flood mitigation strategies, tactics, and/or projects	Community comments from Discovery	Discovery Map; Geodatabase
At Risk Essential Facilities	Essential facilities at risk for flooding	Mercer County Multi-jurisdictional	Discovery Map; Geodatabase
Coordinated Needs Management Strategy (CNMS) Streams	Streams categorized by study validity	Region V Coordinated Needs Management Strategy Inventory \ ISWS	Geodatabase
Community Boundaries	Location of community boundaries	U.S. Census 2013	Discovery Map; Geodatabase
County Boundaries	Location of county boundaries	U.S. Census 2013	Discovery Map; Geodatabase
Dams	Location of dams	USACE National Inventory of Dams 1999 taken from the HAZUS Dams Database	Discovery Map; Geodatabase
EPA 303(d) Streams	Streams included in the EPA 303(d) list of impaired streams	U.S. EPA Office of Water	Geodatabase
FEMA Average Annualized Loss	FEMA's Level 1 Hazus Average Annualized Loss Analysis	FEMA	Discovery Map; Geodatabase
FEMA Composite Risk Analysis	National Flood Risk Analysis HUC Risk Data.	FEMA Region V	Geodatabase
FEMA Public Assistance Data	Location of public assistance grant projects	Federal Emergency Management Agency	Discovery Map; Geodatabase
HUC 8, 10, & 12 Watersheds	Watershed Boundary (HUC8)	USGS National Hydrography Dataset	Discovery Map; Geodatabase
Key Emergency Routes Overtopped	Location of roads and bridges overtopped by flooding	Community comments from Discovery	Discovery Map; Geodatabase
Letters of Map Change	Locations of letters of map change	FEMA Mapping Information Platform Database	Discovery Map; Geodatabase
Other	Items that do not fit into other categories	Community comments from Discovery	Discovery Map; Geodatabase
Other Flood Risk Areas	Locations of flooding outside of SFHA	Community comments from Discovery	Discovery Map; Geodatabase
Roads	Location of interstates and major highways	Illinois Department of Transportation, 2012	Discovery Map; Geodatabase
Significant Land Use Change	Areas of significant land use change	Community comments from Discovery	Discovery Map; Geodatabase
Special Flood Hazard Areas	Location of special flood hazard areas	FEMA Digital Flood Insurance Rate Maps	Discovery Map; Geodatabase
Stream Flow Constrictions	Locations of ice jams and other stream flow constrictions	US Army Corps. Of Engineers - Ice Jam Database, IDNR Office of Water Resources	Discovery Map; Geodatabase
Stream Gages	Locations of stream gages operated by multiple agencies	United States Geological Survey (USGS)	Discovery Map; Geodatabase
Wetlands	Location and type of wetlands and deep water habitats	U.S. Fish and Wildlife Service National Wetlands Inventory	Discovery Map; Geodatabase

Table 3. Data Collection for Lower Rock Watershed

i. Data That Can be Used for Flood Risk Products

Topographic and Imagery Data

As part of the Illinois Height Modernization effort, the Illinois Department of Transportation (IDOT) is leading LiDAR data acquisition for Illinois counties scheduled by IDOT district. Figure 2 displays the LiDAR status for Illinois counties.

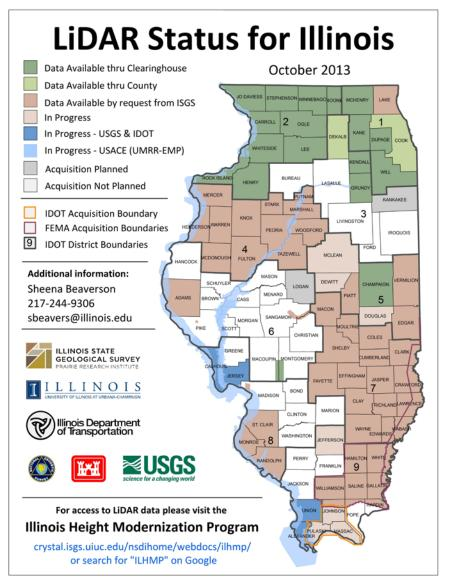


Figure 2. LiDAR Status for Illinois

USGS Gages

The Illinois State Water Survey (ISWS) project teams identified United States Geological Survey (USGS) stream gages in the watershed. The locations of the gages are shown on the Discovery map and are listed in Table 4.

Gage Number	Station Name and Location		
Illinois			
05437500	Rock River at Rockton, IL		
05437600	Rock River Tributary near Rockton, IL		
05437610	Rock River at Latham Park, IL		
05437641	Rock River at Auburn Street at Rockford, IL		
05437695	Keith Creek at Eighth Street at Rockford, IL		
05440650	Stillman Creek Tributary near Holcomb, IL		
05440700	Rock River at Byron, IL		
05440900	Leaf River Tributary near Forreston, IL		
05441000	Leaf River at Leaf River, IL		
05441500	Rock River at Oregon, ILL		
05442000	Kyte River near Flagg Center, IL		
05442300	Rock River at Dixon, IL		
05443000	Rock River above Sinnissippi Dam at Rock Falls, IL		
05443500	Rock River at Como, IL		
05444000	Elk Horn Creek near Penrose, IL		
05444100	Spring Creek Tributary near Coleta, IL		
05445500	Rock Creek near Morrison, IL		
05446000	Rock Creek at Morrison, IL		
05446500	Rock River near Joslin, IL		
05448000	Mill Creek at Milan, IL		
	Wisconsin		
*There are no stream gages within this watershed in WI.			

Table 4. USGS Stream Gages

(USGS, 2013)

ii. Other Data and Information

Mitigation Plans/Status, Mitigation Projects

Multi-Hazard Mitigation Plans (MHMPs) are prepared for unincorporated and incorporated communities to help communities reduce long-term risk to life and property from natural hazards. The plans include comprehensive mitigation strategies intended to promote flood-resilient communities. The ISWS project team reviewed the mitigation strategies in available MHMPs to determine which, if any, were relevant for the Discovery process. Table 5 lists the MHMPs, their status, and their availability for review.

County	МНМР	Hazus	Issue Date	Expiration Date	Available for Review
			inois		
Boone	In Progress	N/A	N/A	N/A	N/A
Carroll	Y	Ν	01/2013	01/2018	Y
DeKalb	Y	Y	06/2013	06/2018	Y
Henry	Meets Requirements Awaiting Adoption	N/A	N/A	N/A	N/A
Lee	Y	Ν	03/2011	03/2016	Y
Mercer	Y	Y	02/2010	02/2015	Y
Ogle	Y	Ν	12/2010	12/2015	Y
Rock Island	Y	Ν	04/2009	04/2014	Y
Stephenson	Application for Update Funding Submitted	Y	06/2008	06/2013	Y
Whiteside	Application for Funding Submitted	N/A	N/A	N/A	N/A
Winnebago	Update in Progress	Ν	07/2008	07/2013	Y

Table 5. MHMPs: Status and Availability

(IEMA, 2014)

CNMS and NFIP Mapping Study Needs

To provide a basis for prioritizing mapping needs in the watershed, a methodology was determined to rank streams based on several criteria. There are a number of flooding issues in the Lower Rock watershed. Streams of concern were identified by performing a spatial analysis of the data to determine where there are combinations of potentially invalid or unverified engineering data, high risk, and community concerns. Three sources of information were used for this initial screening task. The Coordinated Needs Management Strategy (CNMS) Phase III is a geospatial database of stream reaches for which the engineering analyses have been assessed as valid, unverified, or unknown. The data from the CNMS spatial database used for this analysis was updated in November, 2013. The FEMA National Flood Risk Analysis HUC Risk Data were used to provide a relative risk ranking. A Census Block Group GIS layer contains aggregated flood claims data along with 10 weighted parameters used to compute the relative national risk (1 to 10, with 1 being highest risk) by Census Block Group. Study requests contained in CNMS as well as

the local mapping concerns collected at the Discovery meeting were used to identify areas of known flooding issues.

A subset of stream segments was created by combining those stream segments identified as having engineering analyses that may no longer be valid (CNMS unverified) and any stream segment for which comments collected indicate that the special flood hazard area SFHA mapping is inaccurate or inadequate. This subset of stream segments was then intersected with the HUC Risk Data and separated into two categories: high concern for those segments which flow through Census Block Groups with Risk Rankings between 1 and 5; medium concern for those segments which flow through Census Block Groups with Risk Rankings between 6 and 10. Stream segments outside the combined set were categorized as low concern. The entire list of study needs, including stream names, floodplain zone, stream length, and category of concern are provided in Appendix G. Final ranking of CNMS scores are stored in the geodatabase as well as a GIS feature class derived from the CNMS named Streams of Concern. Table 6 displays the Streams of Concern Categorization scoring matrix.

Level of Concern	CNMS Status	Study Request	FEMA Risk Decile
High	Unverified	Yes/No	1-5
' lign	Unknown	Yes	1-5
Medium	Unverified	Yes/No	6-10
	Unknown	Yes	6-10
	Valid	Yes	1-10
Low	Valid	No	n/a
	Unknown	No	n/a

Table 6.Streams of Concern Categorization

Community Rating System (CRS)

The National Flood Insurance Program's (NFIP) Community Rating System (CRS) is a voluntary incentive program that recognizes and encourages community floodplain management activities that exceed the minimum NFIP requirements. As a result, flood insurance premium rates are discounted to reflect the reduced flood risk resulting from the community actions meeting the three goals of the CRS. The three goals are to reduce flood damage to insurable property, strengthen and support the insurance aspects of the NFIP, and encourage a comprehensive approach to floodplain management.

One community and two counties in the Lower Rock River watershed participate in the CRS. Table 7 lists the Lower Rock River watershed communities and counties that participate in the CRS.

Table 7. CRS Communities

Community/County	Rating	Premium Discount
Moline, City of	8	10%
Rock Island County	7	15%
Whiteside County	8	10%

(FEMA, 2014)

Levees

The levees described below are listed in the U.S. Army Corps of Engineers (USACE) National Levee Database (NLD) (USACE, 2014) unless otherwise noted. Feature names used here are based on the NLD. Information on the participation in the USACE Levee Inspections and Levee Certification program, PL84-99, has been included when information was available (USACE, 2001). Status in the PL84-99 program was determined at the time of this report and is subject to change.

Rock River Levees

Several levees exist along the Rock River. The Milan-Big Island Levee System and the Meredosia Back-Door Levee were previously provided provisionally accredited levee status by FEMA for protection against the 1% annual chance flood event. The remainder of the levees along the Rock River may provide some degree of flood protection, but have not been previously shown to provide protection from the 1% annual chance flood event by FEMA.

- The Milan Big Island Levee system, indicated in the National Levee Database as Big Island LDB Mill Creek and Rock River, Milan- RDB Mill Creek/LDB Rock River, Milan-RDB Mill Creek/LDB Rock River, Milan-LDB Mill Creek/Rock River, and Milan-RDB South Slough Mill Creek, is located in Rock Island County, the City of Rock Island, and the Village of Milan near the Rock River confluence with the Mississippi River. The levee system accreditation package was accepted by FEMA on October 2010. Rock Island County FIRM panels 17161C 304, 305, and 308 will need to be revised to reflect the accredited status of this levee. The levee was listed as being in the PL84-99 levee program as of March 2013.
- The Meredosia Levee system includes two levees that were built to protect the Meredosia Ditch Bottomlands area from both Mississippi and Rock River flooding. The Meredosia Ditch Back-Door Levee refers to the levee along the Rock River floodplain at the upstream reach of the Meredosia Ditch draining to the Rock River. The Meredosia Ditch Levee refers to the levee along the Mississippi River. This system was previously shown to provide protection on the FEMA Flood Insurance Rate Maps (FIRMs). During the provisional levee accreditation period, it was determined the Meredosia Back-Door Levee was not expected to meet the accreditation requirements. As of January 2014, FEMA is working with the levee district to resolve an appropriate revised mapping of the Meredosia Ditch

Bottomlands. The levee was listed as being in the PL84-99 levee program as of March 2013.

- The Zuma Canoe Creek Special Service Levee is located on the right bank of the Rock River from approximately River Mile 22.1 to 29.3 and is an earthen embankment approximately 7.6 miles long (USACE Rock Island, August 1988). The non-federal levee provides flood protection for a few residential structures and approximately 2,600 agricultural acres in Rock Island County and re-entered the USACE PL84-99 program as of March 2013. The levee is located at the USGS gage 05446500, near Joslin, Illinois (USACE PL84-99 Eligibility Inspection Report, 1988). The levee has never been shown to provide protection on FEMA Flood Insurance Rate Maps (FIRMs).
- The Penny Slough Drainage & Levee District Levee is a federally built earthen levee approximately 9 miles long on the Rock River from river miles 25.8 to 34.4. The levee district was organized in 1940. The levee was not listed as being in the PL84-99 levee program as of March 2013. The levee has never been shown to provide protection on FEMA FIRMs.
- The Anderson Weaver-Erie Township Levee provides some flood protection to the Village of Erie and the surrounding agricultural area in Whiteside County. The non-federally built earthen levee reaches from River Mile 33 to 39.7 on the Rock River and is approximately 8.4 miles long (USACE Rock Island, May 1988). The levee is not in the USACE National Levee Database but is included in the FEMA Levee Inventory. The levee was not listed as being in the PL84-99 levee program as of March 2013. The levee has never been shown to provide protection on FEMA FIRMs.
- The Charles Brown Levee is located at River Mile 40.6 to 41.5 on the Rock River. The structure provides some protection for the agricultural area behind the levee. The levee is not in the USACE National Levee Database but is included in the FEMA Levee Inventory. The levee has never been shown to provide protection on FEMA FIRMs.
- The Paul Young Levee is located at River Mile 45 on the Rock River. The structure provides some protection for the agricultural area behind the levee. The levee is not in the USACE National Levee Database but is included in the FEMA Levee Inventory. The levee has never been shown to provide protection on FEMA FIRMs.

Rock Creek Levees

- Creamery Road Levee and Rock Creek Levee, levees in Whiteside County, are located on opposite banks along Rock Creek in Whiteside County north of I-88. These levees are along a Zone A floodplain reach of Rock Creek and have not been shown to provide protection on the FEMA FIRMs. The levee is not in the USACE National Levee Database but is included in the FEMA Levee Inventory.
- The Morrison City Park & Golf Course Levee is along the Zone AE reach of Rock Creek in the City of Morrison just upstream of the USGS Rock Creek stream gage at Morrison. The levee has not been shown to provide protection on the FEMA

FIRMs. The levee is not in the USACE National Levee Database but is included in the FEMA Levee Inventory.

Kent Creek South Branch Levees

• The Kent Creek South Branch Levees are downstream of Levings Lake. There are two structures that appear to restrict the floodplain, though they are not included in the effective FEMA Flood Insurance Study (FIS).

Kyte River Levees

- In Ogle County, the Kyte River Levee system is not accredited by FEMA as providing protection for the base flood event but has been previously shown on the FIRMs. These levees are not in the USACE National Levee Database but are included in the FEMA Levee Inventory.
- Rochelle Pond Levees are located upstream of Intermodal Drive on the Kyte River in the City of Rochelle. The base-flood elevation (BFE) is lower than the landside elevations within the water treatment facility site. The site will not show inundation from the 1-percent-annual-chance flood.
- Kyte River Levees are along both banks of an approximately 4.5-mile reach of the Kyte River just downstream of and within the City of Rochelle and Ogle County.
- Beach Creek Levee is located at the Beach Creek confluence with the Kyte River in Ogle County. The levee system included in the FEMA levee inventory lines both banks of Beach Creek from the confluence upstream to the Ogle County line.

Winnebago County Levees

• Several levees are currently indicated in the NLD that are not levees, but were determined to be other flood control structures during ongoing hydrologic and hydraulic analysis in Winnebago County. These include the Kent Creek South Branch Diversion Channel, the Levings Lake Dam, the Alpine Dry Reservoir Dam on Keith Creek, and the Page Park Dam on North Kent Creek.

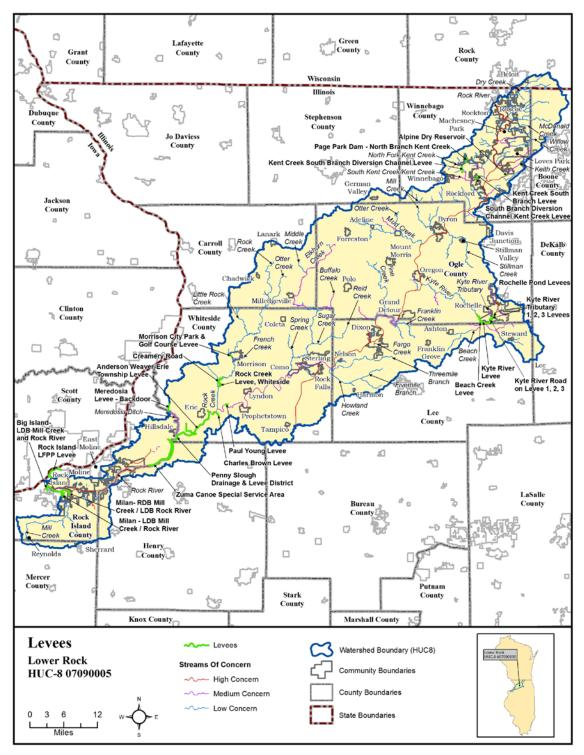


Figure 3. Lower Rock Levees

Floodplain Management/Community Assistance Visits (CAVs)

Community Assistance Contacts (CACs) and Community Assistance Visits (CAVs) are two key methods FEMA uses to identify community floodplain management program deficiencies and violations and to provide technical assistance to resolve these issues. As the state coordinating agency for the National Flood Insurance Program, the Illinois Department of Natural Resources, Office of Water Resources (IDNR/OWR) and the Indiana Department of Natural Resources (IN-DNR), conduct CACs and CAVs as part of their floodplain management programs. A CAV typically consists of a tour of the floodplain to assess any recent construction activities, a review of the local permitting process, and evaluation of the local floodplain ordinance. A meeting with the local floodplain official is held to discuss the NFIP, the local permitting process, any recent flood events, training opportunities, and any program deficiencies.

A CAC can be conducted by a telephone call to the community or a brief visit. The CAC provides a means to establish or re-establish contact with an NFIP community to identify any existing problems or issues and to offer assistance if necessary. Table 8 lists the communities in the watershed and the date of their latest CAV or CAC.

County	Community	CID	CAV	CAC
Page	Caledonia, Village of	170788	N/A	N/A
Boone	Boone County		04/21/2011	12/17/1993
	Chadwick, Village of	170890	N/A	N/A
Carroll	Lanark, City of	170891	N/A	N/A
Carlon	Milledgeville, Village of	170908	N/A	04/25/1997
	Carroll County	170019	02/19/1997	05/19/2009
De Kalb	DeKalb County	170808	09/15/2003	N/A
De Kalb\Lee	Lee, Village of	171035	N/A	N/A
	Cleveland, Village of	170748	N/A	12/22/1994
Lee Henry Milleo Milleo Carro De Kalb De Kalb Lee, Cleve Cleve Ashto Dixon Frank Harm	Colona, City of	170749	04/01/2009	N/A
	Henry County	170739	02/10/2000	03/30/2011
	Ashton, Village of	170415	05/18/2010	N/A
	Dixon, City of	170417	12/28/2005	N/A
	Franklin Grove, Village of	171202	N/A	N/A
Lee	Harmon, Village of	171201	N/A	N/A
	Nelson, Village of	170418	N/A	09/10/1997
	Steward, Village of	170420	N/A	09/20/1994
	Lee County	170413	03/11/1998	03/30/2011
Lee\Ogle	Rochelle, City of	170532	09/24/2003	N/A
	Sherrard, Village of	171262	N/A	N/A
Mercer	Mercer County	170806	03/10/1994	05/17/2007

Table 8. Recent CAVs/CACs

County	Community	CID	CAV	CAC
	Adeline, Village of	170835	N/A	N/A
bgle	Byron, City of	170526	07/10/2006	11/02/1994
	Creston, Village of	171289	N/A	N/A
	Davis Junction, Village of	171076	N/A	N/A
	Forreston, Village of	170527	N/A	09/21/2000
Oale	Hillcrest, Village of	170956	N/A	N/A
Ogle	Leaf River, Village of	170528	N/A	04/25/1997
	Mount Morris, Village of	171290	N/A	N/A
	Oregon, City of	170530	07/10/ 2007	N/A
	Polo, City of	170531	N/A	09/21/2000
	Stillman Valley, Village of	171291	N/A	N/A
	Ogle County	170835 N/A N 170835 N/A N 170526 07/10/2006 1 171289 N/A N alage of 171076 N/A N of 170527 N/A N of 170528 N/A O of 170528 N/A O of 170528 N/A O ge of 171290 N/A N 170531 N/A O O 170587 02/27/2007 I O 170587 02/27/2007 I O 170589 03/24/2004 O O 170590 01/17/2001 I N of 170582 N/A N of	N/A	
	Carbon Cliff, Village of	170584	08/06/2013	09/10/1996
	East Moline, City of	170587	02/27/2007	N/A
	Hillsdale, Village of	170589	03/24/2004	05/15/1997
	Milan, Village of	170590	01/17/2001	N/A
Rock Island	Moline, City of	170591	04/01/2009	N/A
	Oak Grove, Village of	170882	N/A	N/A
	Port Byron, Village of	170592	09/16/2004	N/A
	Rapids City, Village of	170593	N/A	09/05/1997
	Rock Island, City of	175171	03/30/2011	N/A
	Silvis, City of	170595	N/A	09/23/1998
	Rock Island County	170582	03/25/2004	N/A
Rock Island\Henry	Coal Valley, Village of	170585	N/A	N/A
Rock Island\Mercer	Reynolds, Village of	170883	N/A	N/A
	German Valley, Village of	171339	N/A	N/A
Stephenson	Stephenson County	170639	170527 N/A 170528 N/A 170528 N/A 170528 N/A 171290 N/A 170531 N/A 170532 07/10/2007 170531 N/A 170531 N/A 170525 01/16/2013 170584 08/06/2013 170587 02/27/2007 170589 03/24/2004 170590 01/17/2001 170591 04/01/2009 170592 09/16/2004 170593 N/A 170593 N/A 170593 N/A 170595 N/A 170595 N/A 170585 N/A 170585 N/A 170585 N/A 170589 03/24/2004 170639 03/24/2004 170691 N/A 170692 03/24/2004 170693 05/12/1993 170171 N/A 170693	N/A
	Coleta, Village of	171370	N/A	N/A
	Erie, Village of	170689	03/24/2004	09/12/1996
	Lyndon, Village of	170917	N/A	09/10/1997
	Morrison, City of	170691	N/A	09/12/1996
Whiteside	Prophetstown, City of	170692	03/24/2004	N/A
	Rock Falls, City of	170694	12/28/2005	09/08/1997
	Sterling, City of			09/22/2000
	Tampico, Village of	171371	N/A	N/A
	Whiteside County			11/13/1996
	Machesney Park, Village of	171009	07/14/2010	11/01/1994
Winnebago	Rockford, City of	170723	08/30/2006	N/A

Table 8. Recent CAV/CACs (continued)

County	Community	CID	CAV	CAC
	Rockton, Village of	170774	N/A	N/A
	Roscoe, Village of	170724	04/01/2005	N/A
Winnebago	South Beloit, City of	170725	08/31/2006	04/21/2011
	Winnebago, Village of	175183	N/A	N/A
	Winnebago County	170720	08/13/1998	N/A
Winnebago\Boone	Loves Park, City of	170722	07/31/2001	11/01/1994

Table 8. Recent CAV/CACs (continued)

(FEMA, 2013)

Regulatory Mapping

As part of FEMA's Map Modernization program, the ISWS has recently updated several of the countywide Flood Insurance Rate Maps (FIRMs) throughout Illinois. Many of these maps are effective or in the final stages of map adoption. While these maps are in a digital format, they do not necessarily reflect newer hydrologic or hydraulic study information and therefore may not be the most accurate representation of flood risk within the watershed. Table 9 lists the Digital Flood Insurance Rate Map (DFIRM) status for counties in the Lower Rock River watershed.

County	Status	Effective Date				
Illinois						
Boone	Effective	02/18/2011				
Carroll	Effective	12/17/2010				
DeKalb	Effective	01/02/2009				
Henry	Effective	06/02/2011				
Lee	Effective	04/05/2010				
Mercer	Effective	04/19/2010				
Ogle	Effective	12/17/2010				
Rock Island	Effective	04/05/2010				
Stephenson	Effective	03/03/2011				
Whiteside	Effective	02/18/2011				
Winnebago	Effective	09/06/2006				

Table 9. Digital Flood Insurance Rate Map Status

(FEMA, 2013)

IV. Risk MAP Needs and Recommendations

The project team presented the Discovery map and discussed the results of the data collection and analysis with the watershed stakeholders in detail during the Discovery

meeting. This section addresses the areas of concern and interest within the Lower Rock watershed that could be addressed with Risk MAP projects.

i. Floodplain Studies

Although Digital Flood Insurance Rate Maps (DFIRMs) have been produced for many counties in the Lower Rock HUC 8 watershed, there are still study and mapping needs that exist. Using the Coordinated Needs Management System (CNMS) and input from community stakeholders, Illinois State Survey (ISWS) has identified several areas where new or updated studies rank highest in terms of need and risk relative to other locations in the Lower Rock HUC8 watershed. The proposed new study areas and types (detailed or approximate) are listed in Table 10. All streams listed in Table 10 are found in Illinois. A few Lower Rock watershed streams exist in Wisconsin, but none of these streams meet the streams of concern criteria, as defined herein, which are necessary to be listed in Table 10. The entire list of all streams of concern within the Lower Rock watershed is found in Appendix G.

The goal of the floodplain mapping program is to have a high quality, model-based floodplain mapped for all streams that drain greater than 1 square mile. While the mapping needs listed in the following table are the highest priority stream reaches for modeling, there are other mapping needs that also need to be included in any project proposed for this basin. These needs are fully documented in the CNMS. Appendix G lists the additional mapping needs required to meet this goal.

Hydrologic and hydraulic studies were initiated in FFY2009 and 2010 for some of the streams listed in Table 10 as noted in the last column.

Flooding Source	Study Length (Miles)	Effective Study Type	H & H study in progress or completed
Beach Creek	2.45	А	Y
Buffalo Creek	5.84	А	
Coal Creek	2.35	А	
Elkhorn Creek	7.72	А	
Elkhorn Creek	16.63	А	
Grubin Ditch	2.24	А	Y
Illinois And Mississippi Canal Feeder	13.18	А	
John's Creek	3.00	А	Y

Table 10. Mapping Needs

Flooding Source	Study Length (Miles)	Effective	H & H study in
		Study Type	progress or completed
John's Creek	0.83	A	Y
Keith Creek	0.32	Α	Y
Keith Creek	0.40	A	Y
Keith Creek	4.49	AE	Y
Keith Creek	4.32	AE	Y
Kyte River	3.24	А	Y
Kyte River	0.25	AE	Y
Kyte River	0.25	AE	Y
Kyte River	3.67	AE	Υ
Kyte River	4.16	AE	Υ
Kyte River Tributary (Flagg Creek)	0.90	А	Y
Kyte River Tributary (Flagg Creek)	1.06	AE	Y
Lake Mistake Drain	0.80	AE	
Meredosia Ditch	4.86	AE	Y
Meredosia Ditch	4.86	AE	Y
Mud Creek	5.58	А	
North Channel Rock River	1.23	AE	Y
North Channel Rock River	1.23	AE	Y
North Channel Rock River	2.46	AE	Y
North Fork Kent Creek	6.11	AE	Y
Plum Creek	3.46	AE	
Rock Fork South Drainage Ditch	2.33	А	Y
Rock River	11.03	AE	Y
Rock River	15.87	AE	Y
Rock River	18.30	AE	Y
Rock River	18.30	AE	Y
Rock River	28.19	AE	Y
Rock River	29.92	AE	Y
Rock River	2.02	AE	Υ
Rock River	2.02	AE	γ
Rock River	7.16	AE	Υ
Rock River	7.16	AE	Y
Rock River	46.74	AE	Y
Ryley Ditch	0.26	A	Υ
Ryley Ditch	0.69	AE	Y
Ryley Ditch	0.75	AE	Υ

Table 10. Mapping Needs (continued)

Flooding Source	Study Length (Miles)	Effective Study Type	H & H study in progress or completed
Sevenmile Branch	3.89	А	
South Ditch	0.72	AE	Y
South Kent Creek & Kent Creek	1.37	А	
South Kent Creek/Kent Creek	5.02	AE	
Spring Creek	3.74	А	Y
Spring Creek	5.00	AE	Y
Steward Creek	3.38	А	Y
Tributary No. 1	0.23	AE	Y
Unnamed Branch South Kent Creek	1.86	AE	
Unnamed Pond # 1	0.26	AE	Y
Unnamed Tributary No. 1 (Banning Lateral)	0.15	AE	Y
Unnamed Tributary To Willow Creek	3.87	А	Y
West Branch Fargo Creek	0.51	AE	
Willow Creek	3.48	AE	

Table 10. Mapping Needs (continued)

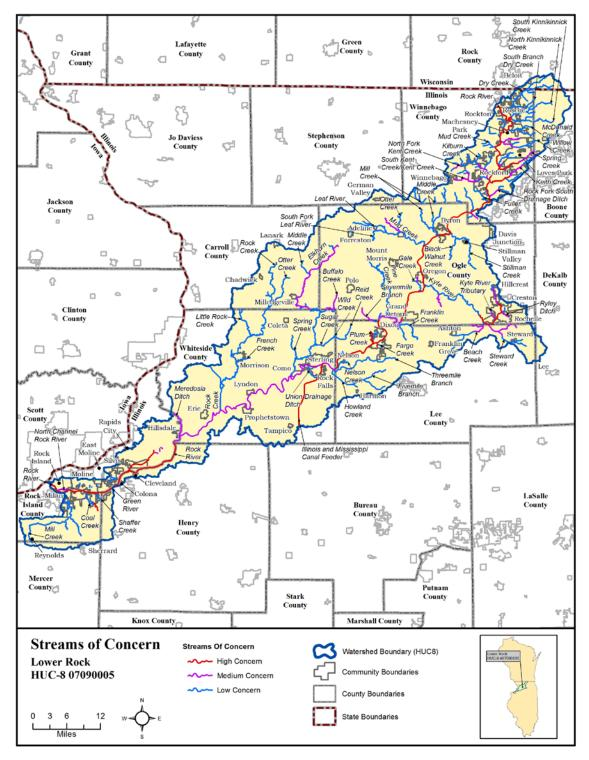


Figure 4. Illinois Streams of Concern

ii. Mitigation Projects

In the Discovery meetings, community stakeholders identified several possible locations in which mitigation projects could reduce the impacts of flooding. Topics of mitigation interest included levees, roads that frequently flood, significant riverine erosion, at-risk essential facilities, stream flow constriction, and recent and/or future development. Table 11 lists the mitigation projects identified during the Discovery meetings and follow-up communications.

Community	Subject(s)	Project	Status	Comment Number
Winnebago Co.	Stream Maintenance	Clear culvert blockage from South Fork Kent Creek at Weldon Road	Identified	13A
Village of Machesney Park	Floodplain Encroachment	Re-assess SFHA due to apartment building encroachment on Willow Creek	Identified	13C
Roscoe Township	Land Use Change	Re-assess SFHA due to fill of flood fringe area to construct a subdivision along Rock River	Identified	13
City of Rockford	Flood control\management	Correct overtopping of Rock River at Country Club Street	Identified	16A
City of Rockford	Flood control\management	Correct overtopping of Rock River at Browns Beach	Identified	16B
Winnebago Co.	Land Use Change	Re-assess SFHA-land NE of Meridian and State Streets\South Fork Kent Creek has seen re-development	Identified	16C
Winnebago Co.	Flood control\management	Correct overtopping of Rock River at Pierport Roadway (Avenue)	Identified	16D
City of Rockford	Flood control\management	Correct drainage problems to eliminate overtopping of Rock River upstream of Kent Creek confluence	Identified	17A
City of Rockford	Flood control\management	Eliminate excess runoff in parking lot adjacent to Keith Creek Tributary, upstream downtown area	Identified	18A
City of Rockford	Flood control\management	Correct overtopping of Rock River at Welsh School- Junction Custer and Huffmann	Identified	18B
City of Rockford	Flood control\management	Correct overtopping of Keith Creek at Charles and 20 th Street	Identified	18C
City of Rockford	Flood control\management	Correct overtopping of South Kent Creek at South Pierpont Ave	Identified	18D
City of Rockford	Flood control\management	Correct overtopping of Keith Creek at 10 th Avenue\ Park	Identified	18E
City of Rockford	Flood control\management	Correct overtopping of Rock River Unnamed Tributary at 20 th Street viaduct	Identified	18F

Table 11. Mitigation Projects

Community	Subject(s)	Project	Status	Comment Number
City of Rockford	Flood control\management	Correct overtopping of Keith Creek at Broadway viaduct	Identified	18G
City of Rockford	Flood control\management	Correct overtopping of Keith Creek at 9 th Street viaduct	Identified	18H
Roscoe Township	Flood control\management	Overtopping of Rock River at Edgemere Terrace	In progress	21A
Roscoe Township	Flood control\management	Correct overtopping of Kinnikinnick Creek between Elevator Road and McCurry Road	Identified	21B
Winnebago Township	Flood control\management	Correct overtopping of South Fork Kent Creek at Cunningham Road	Identified	21D
Rockford Township	Flood control\management	Correct overtopping of North Fork Kent Creek north of Auburn Road; Re- assess SFHA	Identified	21E
Rockford Township	Flood control\management	Correct overtopping of Spring Creek at Spring Creek Road\Alpine Road	Identified	21F
Rockford Township	Flood control\management	Correct overtopping of Keith Creek North of Guilford Road	Identified	21G
Rockford Township	Flood control\management	Re-assess SFHA; Correct overtopping Unnamed Creek at Welworth Avenue\Wentworth Avenue	Identified	21H
Rockford Township	Flood control\management	Flooding issue Welworth Avenue/Wentworth Avenue, South of Charles Street, Rockford Township; un-named creek; Re-assess SFHA	Identified	211
Rockford Township	Flood control\management	Madigan Creek, South of Newburg Road, West of Perryville Road, Rockford Township; flooding issue; Re-assess SFHA	Identified	21J
Rockford Township	Flood control\management	Madigan Creek between Perryville Road and Bell School Road, North of Newburg Road, Rockford Township; flooding issue; Re-assess SFHA	Identified	21K
Cherry Valley Township	Flood control\management	Madigan Creek, south of Harrison Avenue, East of Mulford Road – Chatsworth Drive; Re-assess SFHA	Identified	21L
Rockford Township	Flood control\management	Correct overtopping of Rock River at Blackhawk Island	In progress	21M
City of Rockford	Land use Change	Unnamed Creek; Turnberry Ridge: new development with changes to creek; Zone A; Re-assess SFHA	Identified	22A
City of Rockford	Land use Change	Unnamed Creek; Linden Pante: new development with changes to creek; Zone A; Re-assess SFHA	Identified	22B
City of Rockford	Land use Change	New development at Guildford Crossing on Keith Creek ; Re-assess SFHA	Identified	22C

Table 11. Mitigation Projects (continued)

Community	Subject(s)	Project	Status	Comment Number
City of Loves Park	Land use Change	New development at Riverside Market on Spring Creek; Re-assess SFHA	Identified	22F
City of Rockford	Land use Change	New development at Meadows of Spring Creek on Spring Creek; Re- assess SFHA	Identified	22G
City of Loves Park	Land use Change	Drainage study for possible detention for Howard Creek; proposed mitigation project	In progress	23
City of Loves Park	Land Use Change	Future development. Study needed	Identified	24A
City of Loves Park	Flood control\management	Main Drainage Ditch culvert at Perryville Road upgrade	Identified	26B
City of Rockford	Flood control\management	Overtopping of North Fork Kent Creek at Central Avenue	Identified	30
Village of Rockton	Flood control\management	Ice jam causing overtopping of Rock River adjacent to river locks	Identified	50
City of Rockford	Acquisition	Rock River Water Restoration District has bought and removed several homes	Complete	51
City of Rockford	Structure and Infrastructure Project	Rock River Morgan Street Bridge reconstruction planned for 2011; completion 2012	In Progress	52A
Winnebago Co	Flood control\management	Overtopping of North Fork Kent Creek at Wesley Willows	Identified	52E
City of Rockford \Winnebago Co.\ Machesney Park	Flood control\management	Ice jam causing overtopping of Rock River at Harlem Bridge	In Progress	63A
Machesney Park	Acquisition	Machesney Park Mitigation Program- Rock River	In Progress	63D
City of Rockford	Flood control\management	Ice jam causing overtopping of Rock River at Jefferson Bridge	Identified	63E
Village of Rockton	Land Use Change	Redevelopment within Rock River floodplain; re-assess SFHA	Identified	65

Table 11. Mitigation Projects (continued)

V. Appendix and Tables

Appendix A: Pre-Discovery Meeting Contacts & Materials Appendix B: Stakeholder Contact Information & Meeting Invitations Appendix C: Discovery Meeting Attendance & Handouts Appendix D: Discovery Meeting Summary & Comments Appendix E: Discovery Maps Appendix F: Discovery Meeting Participant Feedback Appendix G: Comprehensive List of Study Needs Appendix H: Post-Discovery

VI. Bibliography

- Bi-State Regional Commission. April 2009. Rock Island County Multi-Jurisdictional Local Hazard Mitigation Plan. [Cited December 30, 2013] Available from: http://www.state.il.us/iema/planning/Documents/Plan_RockIslandCounty.pdf
- DeKalb County Hazard Mitigation Planning Committee. June 2013. *DeKalb County All Natural Hazards Mitigation Plan*. [Cited December 30, 2013] Available from: <u>http://www.state.il.us/iema/planning/Documents/Plan_DeKalbCounty.pdf</u>
- Federal Emergency Management Agency (FEMA). *Community Information System*. [Cited October 21, 2013] Available from: <u>https://isource.fema.gov/cis/loginpage.do</u>
- Federal Emergency Management Agency (FEMA). About The National Flood Insurance Program: Overview. [Cited October 22, 2103] Available from: <u>http://www.floodsmart.gov/floodsmart/pages/about/nfip_overview.jsp</u>
- Fuller, Mossbarger, Scott and May Engineers, Inc. July 2008. Winnebago Countywide Multi-Hazard Mitigation Plan. [Cited December 30, 2013] Available from: http://www.state.il.us/iema/planning/Documents/Plan_WinnebagoCounty.pdf
- Illinois Emergency Management Agency (IEMA). [Cited October 22, 2013] Available from: <u>http://www.state.il.us/iema/planning/MitigationPlanning.asp</u>
- Illinois Department of Natural Resources Office of Realty and Environmental Planning (IDNR/ OREP). 1998. *The Lower Rock River Basin: An Inventory of the Region's Resources*. [Cited December 30, 2013] Available from: <u>http://dnr.state.il.us/orep/pfc/assessments/LRP/toc.htm</u>
- Illinois Emergency Management Agency (IEMA). [Cited October 9, 2013] Available from: <u>http://www.state.il.us/iema/planning/planning.htm</u>
- Illinois Environmental Protection Agency (IEPA). 1996. Watersheds of Illinois. [Cited December 9, 2013] Available from: <u>http://www.state.il.us/iema/planning/Documents/Plan_WinnebagoCounty.pdf</u>
- Illinois State Geological Survey (ISGS). *Illinois Height Modernization Program*. [Cited January 3, 2014] Available from: http://crystal.isgs.uiuc.edu/nsdihome/webdocs/ilhmp/

- Illinois State Water Survey (ISWS), Department of Natural Resources (IDNR). 2004. Knapp, H. V. and A.M. Russell. *Rock River Basin Streamflow Assessment Model* [Cited December 29, 2013] Available from: <u>http://www.isws.illinois.edu/pubdoc/CR/ISWSCR2004-02.pdf</u>
- Johnson, Depp, and Quisenberry. January 2013. Michaud, G.R. and A. J. Bostwick. *Carroll County Multi-Jurisdictional Natural Hazards Mitigation Plan*. [Cited December 30, 2013] Available from: http://www.state.il.us/iema/planning/Documents/Plan_CarrollCounty.pdf
- Johnson, Depp, and Quisenberry. March 2011. Michaud, G.R. and A. J. Bostwick. *Lee County Multi-Jurisdictional Natural Hazards Mitigation Plan.* [Cited December 30, 2013] Available from: <u>http://www.state.il.us/iema/planning/Documents/Plan_LeeCounty.pdf</u>
- Johnson, Depp, and Quisenberry. December 2010. Michaud, G.R. and A. J. Bostwick. *Ogle County Multi-Jurisdictional Natural Hazards Mitigation Plan*. [Cited December 30, 2013] Available from: <u>http://www.state.il.us/iema/planning/Documents/Plan_OgleCounty.pdf</u>

University of Illinois Extension. February 2010. Mercer County Multi-Jurisdictional Natural

Hazards Mitigation Plan. [Cited December 30, 2013] Available from: http://www.state.il.us/iema/planning/Documents/Plan_MercerCounty.pdf

- U.S. Army Corps of Engineers (USACE). September 30, 2001. *Appendix B Public Law* 84-99. [Cited March 14, 2014] Available from: <u>http://140.194.76.129/publications/eng-regs/ER_500-1-1/a-b.pdf</u>
- U.S. Army Corps of Engineers (USACE). 2014. *National Levee Database*. Available from: <u>http://nld.usace.army.mil/egis/f?p=471:1</u>:
- U.S. Army Corps of Engineers, Rock Island District (USACE, Rock Island). May 1988. *PL 84 – 99 Anderson Weaver – Erie Township Levee, Rock River, Whiteside County, Illinois.*
- U.S. Army Corps of Engineers, Rock Island District (USACE, Rock Island). August 1988. *PL 84 – 99 Eligibility Inspection Report Zuma-Canoe Creek, Special Service Area Levee, Rock River, Rock Island County.*
- U.S. Census Bureau, U.S. Department of Commerce. *State and County QuickFacts*. [Cited May 10, 2013] Available from: http://quickfacts.census.gov/qfd/states/17000.html

U.S. Geological Survey (USGS). 2013. USGS National Water Information System: Web Interface Water Resources Peak Streamflow Data. [Cited October 22, 2013] Available from: <u>http://nwis.waterdata.usgs.gov</u>

Vandewalle and Associates. June 2008. *Stephenson County Multi-Hazard Mitigation Pla*n. [Cited December 30, 2013] Available from: http://www.state.il.us/iema/planning/Documents/Plan_RockIslandCounty.pdf